Planning Proposal under section 55 of the *Environmental Planning* & *Assessment Act 1979*



Several Rezonings to Correct Zoning Errors within the Richmond Valley LEP 2012



Land Affected by this Planning Proposal:

- Lot 475 DP755624 760 Woodburn-Evans Head Road, Evans Head
- Lot 11 DP777379, 3280 Busbys Flat Road, Busbys Flat
- Approximately 4000m² of Broadwater National Park, Pacific Highway, Broadwater

RPA: Richmond Valley Council RPA Ref: PP2016/0002 Date: 22 January 2016

PP Version: v 3.0

Table of Amendments

Version	Amendment	Date
1.0	Original Planning Proposal – Submitted for Gateway Determination	4 Nov 2015
2.0	Insert Gateway Determination	17 Dec 2015
3.0	Insert Public Notice for Exhibition between 27 Jan 2016 and 12 Feb 2016	22 Jan 2016
	Insert Agency Submissions from NSW Rural Fire Service and NSW National Parks and Wildlife Service	

Richmond Valley Council PP2016/0002

Several Rezonings to Correct Zoning Errors within the *Richmond Valley LEP* 2012

Contents	
Table of Amendments	ii
Exhibition Information	V
Planning Proposal	
Background	1
Item 1 – Rezone Lot 475 DP755624 – 760 Wood Road, Evans Head as RU1 Primary Production	
Part 1 – Objectives or Intended Outcomes	3
Part 2 – Explanation of Provisions	4
Proposed Amendments	5
Part 3 – Justification	7
Section A – Need for the planning proposa	1 7
Section B – Relationship to Strategic Planr	ning Framework 7
Section C - Environmental, social, and eco	nomic impact 9
Section D - State and Commonwealth inter	rests 10
Item 2 – Rezone Lot 11 DP777379 – 3280 Bu Busbys Flat as RU1 Primary Production	
Part 1 – Objectives or Intended Outcomes	11
Part 2 – Explanation of Provisions	11
Proposed Amendments	13
Part 3 – Justification	14
Section A – Need for the planning proposa	l 14
Section B – Relationship to Strategic Planr	ning Framework 14
Section C - Environmental, social, and eco	nomic impact 17
Section D - State and Commonwealth inter	rests 17
Item 3 – Rezone Part of Broadwater National Park	as Zone E119
Part 1 – Objectives or Intended Outcomes	19
Part 2 – Explanation of Provisions	19
Proposed Amendments	21
Part 3 – Justification	21
Section A – Need for the planning proposa	l 21
Section B – Relationship to Strategic Plann	ning Framework 21
Section C - Environmental, social, and eco	nomic impact 24

Section D - State and Commonwealth interests	24
Details Relating to All Items	27
Part 4 – Mapping	27
Land Zone Map	28
Lot Size Map	32
Dwelling Opportunity Map	35
Part 5 – Community Consultation	37
Part 6 – Project Timeline	37
Contact Details	38
Appendix A – List of Proposed Amendments	39
Attachment 1 – Gateway Determination	41
Attachment 2 – Information Checklist	47
Attachment 3 – Evaluation Criteria for the Delegation of plan making functions	49

Richmond Valley Council 2015, 2016

Casino Administration Office.

Cnr Walker Street and Graham Place (Locked Bag 10) CASINO NSW 2470 Phone (02) 6660 0300 - Fax (02) 66600 1300

Evans Head Administration Office.

Cnr Woodburn Street and School Lane EVANS HEAD NSW 2473 Phone (02) 6682 4392 - Fax (02) 6682 4252

Email. council@richmondvalley.nsw.gov.au **Web.** www.richmondvalley.nsw.gov.au

Exhibition Information

The Gateway Determination issued on 26 November 2015 requires this Planning Proposal to be publicly exhibited for a minimum period of 14 days.

Exhibition will commence on Wed. 27 January 2016 with submissions closing on Fri. 12 February 2016.

The following public notice has been prepared for this exhibition-

Public Exhibition Planning Proposal PP-2016/02 - Rezonings to Correct Several Zoning Errors

Planning Proposal PP2016/02 seeks to amend the Richmond Valley Local Environmental Plan 2012 by rezoning 3 parcels of land that were incorrectly zoned when the LEP was made in 2012. These include rezoning:

- Item 1 Lot 475 DP755624, 760 Woodburn-Evans Head Road, Evans Head from Zone IN1 General Industry to Zone RU1 Primary Production; change the minimum lot size (MLS) from 5000m² to 40ha; and recognise the land as having a dwelling opportunity;
- Item 2 Lot 11 DP777379, 3280 Busbys Flat Road, Busbys Flat from Zone RU3 Forestry to Zone RU1 Primary Production; and apply a 100ha MLS: and
- Item 3 4000m² area of Broadwater National Park (adjoining the former Broadwater Landfill Site) from Zone SP2 Infrastructure (Waste or Resource Management Facility) to Zone E1 National Parks and Nature Reserves.

The Planning Proposal will be exhibited from Wednesday, 27 January 2016 with submissions closing on Friday, 12 February 2016. Documentation on the proposal may be inspected at Council's Customer Service Centres in Casino and Evans Head, and in the On Exhibition section of Council's website www.richmondvalley.nsw.gov.au.

Any person may make a written submission to Council, addressed to - The Chief Executive Officer, Richmond Valley Council, Locked Bag 10, CASINO NSW 2470, or by

Email to council@richmondvalley.nsw.gov.au

Notes. Submissions are public documents.

Political Donations must be declared. Section 147(5) of the Environmental Planning and Assessment Act 1979 states in part:

"A person who makes a relevant public submission to a council in relation to a relevant planning application made to the council is required to disclose the following reportable political donations and gifts (if any) made by the person making the submission or any associate of that person within the period commencing 2 years before the submission is made and ending when the application is determined:

- (a) all reportable political donations made to any local councillor of that
- (b) all gifts made to any local councillor or employee of that council."

Further information is available from Council on (02) 66600300.

For publication in the Express Examiner on Wed. 27 January 2016.

Planning Proposal

This is a Planning Proposal prepared under section 55 of the *Environmental Planning* and Assessment Act 1979, in relation to a proposed amendment to the *Richmond Valley Local Environmental Plan 2012*. It has been prepared by Richmond Valley Council (the Relevant Planning Authority (the RPA)), and will be used to describe the purpose of the amendment when dealing with the NSW Department of Planning and Environment (DP&E).

Background

Proposal	This Planning Proposal seeks to amend the <i>Richmond Valley Local Environmental Plan 2012</i> by rezoning 3 separate parcels of land that were found to be incorrectly zoned during the preparation of the Comprehensive SI LEP. This Planning Proposal seeks to:			
	Item 1.	Rezone Lot 475 DP755624 – 760 Woodburn-Evans Head Road, Evans Head from Land Zone IN1 General Industry to RU1 Primary Production, and at the same time change the minimum lot size from 5000m ² to 40ha, and recognise the land as having a dwelling opportunity.		
	Item 2. Rezone Lot 11 DP777379, 3280 Busbys Flat Road, Busbys Flat from Land Zone RU3 Forestry to RU1 Primary Production, and at the same time apply a 100ha minimum lot size, and recognised the land as having a dwelling opportunity.			
	Item 3.	Rezone approximately 4000m ² of Broadwater National Park from Land Zone SP2 Infrastructure (Waste or Resource Management Facility) to E1 National Parks and Nature Reserves.		
Property Details	This Pla above.	anning Proposal will only apply to the land identified		
Applicant Details	Richmor	nd Valley Council		
Land Owner	Item 1.	Lot 475 DP755624 is held in the ownership of Mr C & Mrs J Uebergang		
	Item 2.	Lot 11 DP777379 is held in the ownership of RMS Australian Forests Assets Pty Ltd		
	Item 3.	Broadwater National Park is held in the ownership of the Crown and managed by the NSW National Parks and Wildlife Service.		

Brief History

Richmond Valley LEP 2012 was a comprehensive Standard Instrument LEP that commenced on 21 April 2012.

One of the main objectives during preparation of this LEP was to retrofit the new SI Land Zones to existing zones on a like for like basis. There were also zoning changes made to the LEP but these were negotiated on a case by case basis.

The 3 properties featured in this Planning Proposal had their zoning changed during the preparation of the SI LEP. It is believed that the land zonings applied, and subsequently the Lot Size and Dwelling Opportunities that was applied to the lands, were incorrect. This Planning Proposal will attempt to restore these properties to the correct zoning.

Item 1 - The land was zoned 1(b1) - Rural (Secondary Agricultural Land) under the Richmond River LEP 1992. It is now zoned IN1 General Industry. The zoning change arose when adjoining land, that was zoned 4(a) - Industrial was retrofitted to the IN1 zoning. It was considered at the time that the an IN1 zoning would be better suited for Lot 475, however, the owner was not consulted on the change and in retrospect it has caused them financial hardship. It is therefore, proposed to return the land to a rural zoning such as RU1 Primary Production. The land's MLS will also be changed to reflect the zoning change, and the presence of a dwelling on the land will be reflected on the Dwelling Opportunity Map.

Item 2 - The land was zoned 1(b1) - Rural (Secondary Agricultural Land) under the Richmond River LEP 1992. It is now zoned RU3 Forestry. The land is held as Freehold Title by MS Australian Forests Assets Pty Ltd. The RU3 zoning is only meant to apply to State Forests and not privately owned It is proposed to rezone the land as RU1 Primary Production. A MLS of 100ha will also be applied to the land.

Item 3 – The land forms part of the Broadwater National Park. Cadastral mapping of the land in 2012 showed it to be part of the adjoining Broadwater Landfill site. As such an SP2 Zoning was applied. Recent corrections by NSW LPI to the cadastral mapping, resulting from Pacific Highway upgrade survey work, shows that the Broadwater Landfill site to be about 40 metres narrower than previously mapped. As a result part of the National Park is now Zoned SP2 Infrastructure. It is proposed to change this 4000m² area's zoning to E1 National Parks and Nature Reserves to reflect the lands reservation status.

Item 1 – Rezone Lot 475 DP755624 – 760 Woodburn-Evans Head Road, Evans Head as RU1 Primary Production

Part 1 – Objectives or Intended Outcomes

The intended outcome from this Planning Proposal is to:

 rezone Lot 475 DP755624, 760 Woodburn-Evans Head Road, Evans Head, by amending the Land Zone Map to change the land's zoning from IN1 General Industry to RU1 Primary Production.

As a consequence of the above amendment the following additional actions will be necessary:

- amend the Lot Size Map to change the land's Minimum Lot Size from 5000m² to 40ha; and
- amend the Dwelling Opportunity Map to show the land as having a dwelling opportunity.



Figure 1.1. Locality Plan showing Lot 475, 760 Woodburn-Evans Head Road, Evans Head

Part 2 – Explanation of Provisions

Lot 475 is located less than 1 km from the fringe of Evans Head Township. This 916m² property is developed with a single dwelling-house. Under the former Richmond River Local Environmental Plan 1992 the lot was zoned 1(b1) - Rural (Secondary Agricultural Land), with adjoining land being zoned 4(a) Industrial, see Figure 1.2.

The Richmond Valley LEP 2012 adopted 18 SI LEP Zones, with Zone RU1 Primary Production being the equivalent zone to the former Zone 1(b1), and Zone IN1 General Industry being the equivalent zone to the former Zone 4(a).

When the SI LEP was being prepared, Council changed the zoning of Lot 475 to Zone IN1 so that it was consistent with that of adjoining land, see Figure 1.3. It also considered the owner would benefit from having the land zoned IN1, as this higher order zoning would provide additional redevelopment opportunities that rural zoned land would not otherwise have. Unfortunately, Council can find no record of direct consultation with the owners during the SI LEP community consultation.

Since the IN1 zoning was applied by the Richmond Valley LEP 2012, commencing on 21 April 2012, the owners have attempted to refinance a residential loan they have over the land. Because the land is now zoned IN1, the financial institution is refusing to refinance with a residential loan. In fact they will only issue business loans (that can't be used for residential assets) over industrial or commercially zoned land. The owners have received similar responses from other financial institutions. If the land's zoning is not changed back to something equivalent to the former 1(b1) Zone, the financial institution will cancel the loan. The owners have now been placed under financial hardship and risk losing their home.

It is Council's intention to restore the land to an equivalent 1(b1) zoning by applying the RU1 Primary Production zone. This change will further necessitate changing the minimum lot size on the Lot Size Map, from 5000m² to 40ha, and recognising the land with a dwelling opportunity.

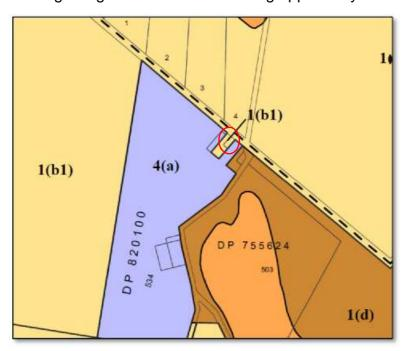


Figure 1.2. Extract from Richmond River LEP 1992, where Lot 475 was Zoned 1(b1) - Rural (Secondary Agricultural Land).

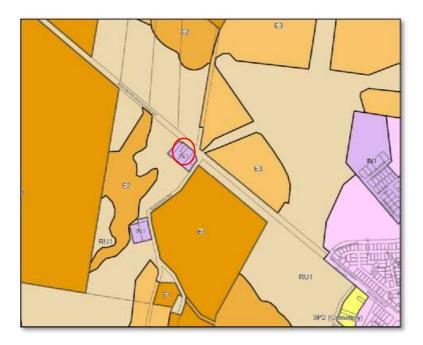


Figure 1.3. Extract from Richmond Valley LEP 2012 Land Zone Map showing Lot 475 Zoned IN1 General Industry.

Proposed Amendments

In brief, it is proposed to zone Lot 475 DP755624, 760 Woodburn-Evans Head Road, Evans Head as Zone RU1 Primary Production, with a Minimum Lot Size of 40ha, and a dwelling opportunity.

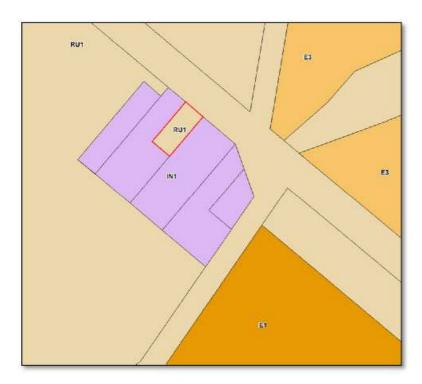


Figure Proposed 1.4. Amendment to the Richmond Valley LEP 2012 Lot Size Map - Sheet 10A - to identify Lot 475 DP755624 as being within Zone RU1 Primary Production.

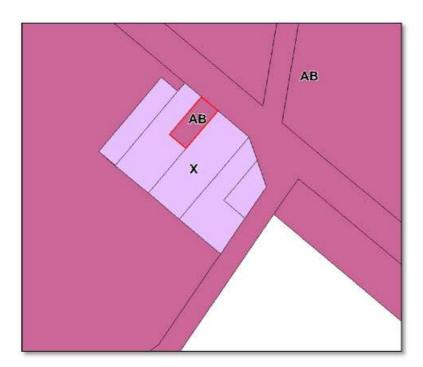


Figure 1.5. Proposed Amendment to the Richmond Valley LEP 2012 Lot Size Map - Sheet 10A - to identify Lot 475 DP755624 as being within Area AB (having a minimum lot size of 40ha).

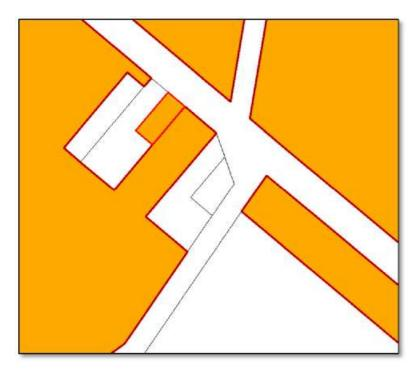


Figure 1.6. Proposed Amendment to the Richmond Valley LEP 2012 Dwelling Opportunity Map - Sheet 10 to identify Lot 475 DP755624 as having a dwelling opportunity.

Part 3 – Justification

Section A - Need for the planning proposal

- Is the planning proposal a result of any strategic study or report?
 No.
- 2. Is the planning proposal the best means of achieving the objectives or intended outcomes, or is there a better way?

Yes.

Section B - Relationship to Strategic Planning Framework

3. Is the planning proposal consistent with the objectives and actions contained within the applicable regional or sub-regional strategy (including the Sydney Metropolitan Strategy and exhibited draft strategies)?

Not inconsistent.

4. Is the planning proposal consistent with the local council's Community Strategic Plan or other local strategic plan?

Yes.

5. Is the planning proposal consistent with applicable State Environmental Planning Policies?

Table 1 outlines all State Environmental Planning Policies (SEPPs) and whether they are applicable and consistent. Where there is an inconsistency it will be further explained, including justification for the inconsistency, immediately following Table 1.

Table 1.1. Consideration of State Environmental Planning Policies

	Applicable	Consistent
SEPP No 1-Development Standards	No	
SEPP No 6-Number of Storeys in a Building	No	
SEPP No 14-Coastal Wetlands	No	
SEPP No 15-Rural Landsharing Communities	No	
SEPP No 21-Caravan Parks	No	
SEPP No 22-Shops and Commercial Premises	No	
SEPP No 30-Intensive Agriculture	No	
SEPP No 33-Hazardous and Offensive Development	No	
SEPP No 36-Manufactured Home Estates	No	
SEPP No 44-Koala Habitat Protection	No	
SEPP No 60-Canal Estate Development	No	

	Applicable	Consistent
SEPP No 55-Remediation of Land	No	
SEPP No 62-Sustainable Aquaculture	No	
SEPP No 64-Advertising and Signage	No	
SEPP No 65-Design Quality of Residential Flat Development	No	
SEPP No 71-Coastal Protection	No	
SEPP (Affordable Rental Housing) 2009	No	
SEPP (Building Sustainability Index: BASIX) 2004	No	
SEPP (Exempt and Complying Development Codes) 2008	No	
SEPP (Housing for Seniors or People with a Disability) 2004	No	
SEPP (Infrastructure) 2007	No	
SEPP (Major Development) 2005	No	
SEPP (Mining, Petroleum Production and Extractive Industries) 2007	No	
SEPP (Rural Lands) 2008	Yes	Yes
SEPP (Temporary Structures and Places of Public Entertainment) 2007	No	
SEPP (State and Regional Development) 2011	No	

There are no inconsistencies between this Planning Proposal and any SEPP.

6. Is the planning proposal consistent with applicable Ministerial Directions (s.117 directions)?

Table 2 outlines all Section 117 Directions (s117) and whether they are applicable and consistent. Where there is an inconsistency it will be further explained, including justification for the inconsistency, immediately following Table 2.

Table 1.2. Consideration of S117 Directions

	Applicable	Consistent
1. Employment and Resources		
1.1 Business and Industrial Zones	Yes	Yes
1.2 Rural Zones	No	
1.3 Mining, Petroleum Production and Extractive Industries	No	
1.4 Oyster Aquaculture	No	
1.5 Rural Lands	No	
2. Environment and Heritage		
2.1 Environment Protection Zones	No	
2.2 Coastal Protection	No	
2.3 Heritage Conservation	No	
2.4 Recreation Vehicle Areas	No	

	Applicable	Consistent
3. Housing, Infrastructure and Urban Development		
3.1 Residential Zones	No	
3.2 Caravan Parks and Manufactured Home Estates	No	
3.3 Home Occupations	No	
3.4 Integrating Land Use and Transport	No	
3.5 Development Near Licensed Aerodromes	No	
3.6 Shooting Ranges	No	
4. Hazard and Risk		
4.1 Acid Sulfate Soils	Yes	Yes
4.2 Mine Subsidence and Unstable Land	No	
4.3 Flood Prone Land	No	
4.4 Planning for Bushfire Protection	No	
5. Regional Planning		
5.1 Implementation of Regional Strategies	Yes	Yes
5.2 Sydney Drinking Water Catchments	No	
5.3 Farmland of State and Regional Significance on the NSW Far North Coast	No	
5.4 Commercial and Retail Development along the Pacific Highway, North Coast	No	
5.5 Development in the vicinity of Ellalong, Paxton and Millfield (Cessnock LGA)	NA	
5.6 Sydney to Canberra Corridor	NA	
5.7 Central Coast 2008	NA	
5.8 Second Sydney Airport: Badgerys Creek	NA	
6. Local Plan Making		
6.1 Approval and Referral Requirements	No	
6.2 Reserving Land for Public Purposes	No	
6.3 Site Specific Provisions	No	
7. Metropolitan Planning		
7.1 Implementation of the Metropolitan Plan for Sydney 2036	NA	

There are no inconsistencies between this Planning Proposal and any Direction.

Section C - Environmental, social, and economic impact

7. Is there any likelihood that critical habitat or threatened species populations or ecological communities, or their habitats, will be adversely affected as a result of the proposal?

No.

8. Are there any other likely environmental effects as a result of the planning proposal and how are they proposed to be managed?

Nil.

9. How has the planning proposal adequately addressed any social and economic effects?

Yes. The owner has been placed under unnecessary hardship because of the IN1 Zoning that was applied to the land when the SI LEP was prepared. This Planning Proposal attempts to rectify this grievance by reverting to an equivalent rural zoning that applied prior to the SI LEP. This being Zone RU1 Primary Production.

Section D - State and Commonwealth interests

- **10.** Is there adequate public infrastructure for the planning proposal? Yes.
- 11. What are the views of State and Commonwealth public authorities consulted in accordance with the Gateway determination?

Nil.

Item 2 – Rezone Lot 11 DP777379 – 3280 Busbys Flat Road, Busbys Flat as RU1 Primary Production

Part 1 – Objectives or Intended Outcomes

The intended outcome from this Planning Proposal is to:

 rezone Lot 11 DP777379, 3280 Busbys Flat Road, Busbys Flat, by amending the Land Zone Map to change the land's zoning from RU3 Forestry to RU1 Primary Production.

As a consequence of the above amendment the following additional actions will be necessary:

amend the Lot Size Map to apply a Minimum Lot Size of 100ha.

Note. It will not be necessary to amend the Dwelling Opportunity Map as this land already has a dwelling opportunity identified on that map.

Part 2 – Explanation of Provisions

Lot 11 DP777379 is located in a remote area in the western part of the Council area. This 131 ha property is developed with a private forest plantation.

Under the former *Richmond River Local Environmental Plan 1992* the land was zoned 1(b1) – Rural (Secondary Agricultural Land), see Figure 1.2, and was surrounded on its northern, southern and western boundaries by State Forests, contained in Zone 1(f) Forestry.

The *Richmond Valley LEP 2012* adopted 18 SI LEP Zones, with Zone RU1 Primary Production being the equivalent zone to the former Zone 1(b1), and Zone RU3 Forestry being the equivalent zone to the former Zone 1(f) Forestry.

When the SI LEP was being prepared, it was intended that Zone RU3 Forest would only apply to State Forests. The application of the RU3 zoning to Lot 11 was done in error and is proposed to be corrected by this Planning Proposal. The appropriate zoning should be Zone RU1 which is equivalent to the former 1(b1) zoning.

This change will further necessitate applying a W1 Natural Waterways zoning over Busbys Creek (which previously passed through Zone RU3) so it is consistent with the application of the Zone W1 above and below Lot 11.

Furthermore, as a consequence of changes to the zoning of Lot 11, a minimum lot size (MLS) of 100ha will be applied to the land on the Lot Size Map, see Figure 2.5.

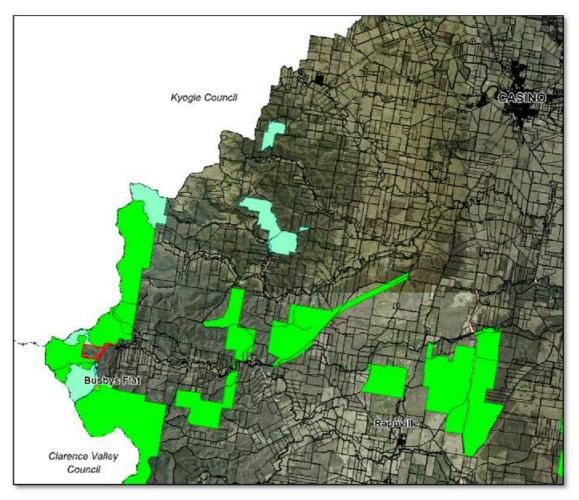


Figure 2.1. Locality Plan showing Lot 11, 3280 Busbys Flat Road, Busbys Flat

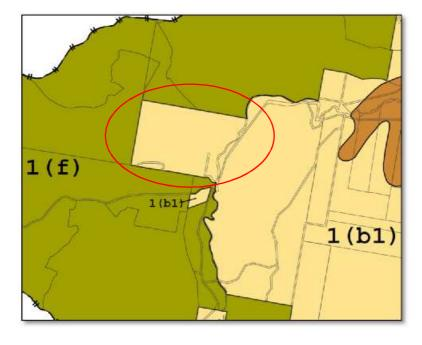


Figure 2.2 – Extract from Richmond River LEP 1992, where Lot 11 was Zoned 1(b1) – Rural (Secondary Agricultural Land).

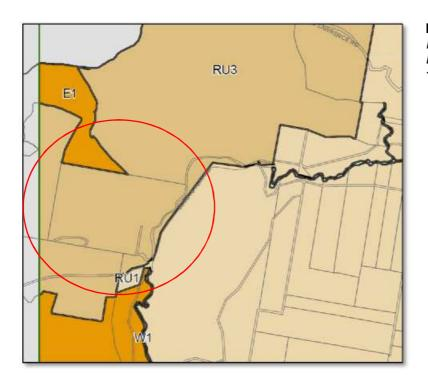


Figure 2.3. Extract from Richmond Valley LEP 2012 Land Zone Map showing Lot 11 Zoned RU3 Forestry.

Proposed Amendments

In brief, it is proposed to zone Lot 11 DP777379, 3280 Busbys Flat Road, Busbys Flat as Zone RU1 Primary Production, with a Minimum Lot Size of 100ha, and a dwelling opportunity. Zone W1 will also be applied to Busbys Creek where it previously traversed through Zone RU3

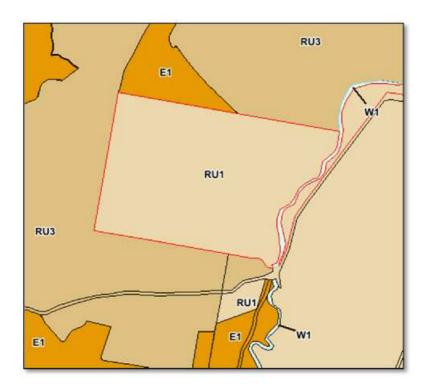


Figure 2.4. Proposed Amendment to the Richmond Valley LEP 2012 Lot Size Map - Sheet 3 - to identify Lot 11 DP77379 as being within Zone RU1 Primary Production.

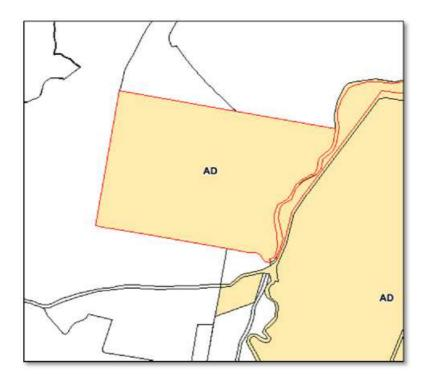


Figure 2.5. Proposed Amendment to the *Richmond Valley LEP 2012 Lot Size Map* - Sheet 3 - to identify Lot 11 DP777379 as being within Area AD (having a minimum lot size of 100ha).

Part 3 – Justification

Section A – Need for the planning proposal

- Is the planning proposal a result of any strategic study or report?
 No.
- 2. Is the planning proposal the best means of achieving the objectives or intended outcomes, or is there a better way?

Yes.

<u>Section B – Relationship to Strategic Planning Framework</u>

3. Is the planning proposal consistent with the objectives and actions contained within the applicable regional or sub-regional strategy (including the Sydney Metropolitan Strategy and exhibited draft strategies)?

Yes.

4. Is the planning proposal consistent with the local council's Community Strategic Plan or other local strategic plan?

Yes.

5. Is the planning proposal consistent with applicable State Environmental **Planning Policies?**

Table 1 outlines all State Environmental Planning Policies (SEPPs) and whether they are applicable and consistent. Where there is an inconsistency it will be further explained, including justification for the inconsistency, immediately following Table 1.

Table 2.1. Consideration of State Environmental Planning Policies

	Applicable	Consistent
SEPP No 1-Development Standards	No	
SEPP No 6-Number of Storeys in a Building	No	
SEPP No 14-Coastal Wetlands	No	
SEPP No 15-Rural Landsharing Communities	No	
SEPP No 21-Caravan Parks	No	
SEPP No 22-Shops and Commercial Premises	No	
SEPP No 30-Intensive Agriculture	No	
SEPP No 33-Hazardous and Offensive Development	No	
SEPP No 36-Manufactured Home Estates	No	
SEPP No 44-Koala Habitat Protection	No	
SEPP No 60-Canal Estate Development	No	
SEPP No 55-Remediation of Land	No	
SEPP No 62-Sustainable Aquaculture	No	
SEPP No 64-Advertising and Signage	No	
SEPP No 65-Design Quality of Residential Flat Development	No	
SEPP No 71-Coastal Protection	No	
SEPP (Affordable Rental Housing) 2009	No	
SEPP (Building Sustainability Index: BASIX) 2004	No	
SEPP (Exempt and Complying Development Codes) 2008	No	
SEPP (Housing for Seniors or People with a Disability) 2004	No	
SEPP (Infrastructure) 2007	No	
SEPP (Major Development) 2005	No	
SEPP (Mining, Petroleum Production and Extractive Industries) 2007	No	
SEPP (Rural Lands) 2008	No	
SEPP (Temporary Structures and Places of Public Entertainment) 2007	No	
SEPP (State and Regional Development) 2011	No	

There are no inconsistencies between this Planning Proposal and any SEPP.

6. Is the planning proposal consistent with applicable Ministerial Directions (s.117 directions)?

Table 2 outlines all Section 117 Directions (s117) and whether they are applicable and consistent. Where there is an inconsistency it will be further explained, including justification for the inconsistency, immediately following Table 2.

Table 2.2. Consideration of S117 Directions

	Applicable	Consistent
1. Employment and Resources		
1.1 Business and Industrial Zones	No	
1.2 Rural Zones	No	
1.3 Mining, Petroleum Production and Extractive Industries	No	
1.4 Oyster Aquaculture	No	
1.5 Rural Lands	No	
2. Environment and Heritage		
2.1 Environment Protection Zones	No	
2.2 Coastal Protection	No	
2.3 Heritage Conservation	No	
2.4 Recreation Vehicle Areas	No	
3. Housing, Infrastructure and Urban Development		
3.1 Residential Zones	No	
3.2 Caravan Parks and Manufactured Home Estates	No	
3.3 Home Occupations	No	
3.4 Integrating Land Use and Transport	No	
3.5 Development Near Licensed Aerodromes	No	
3.6 Shooting Ranges	No	
4. Hazard and Risk		
4.1 Acid Sulfate Soils	No	
4.2 Mine Subsidence and Unstable Land	No	
4.3 Flood Prone Land	Yes	Yes
4.4 Planning for Bushfire Protection	No	
5. Regional Planning		
5.1 Implementation of Regional Strategies	Yes	Yes
5.2 Sydney Drinking Water Catchments	No	
5.3 Farmland of State and Regional Significance on the NSW Far North Coast	No	
5.4 Commercial and Retail Development along the Pacific Highway, North Coast	No	

	Applicable	Consistent
5.5 Development in the vicinity of Ellalong, Paxton and Millfield (Cessnock LGA)	NA	
5.6 Sydney to Canberra Corridor	NA	
5.7 Central Coast 2008	NA	
5.8 Second Sydney Airport: Badgerys Creek	NA	
6. Local Plan Making		
6.1 Approval and Referral Requirements	No	
6.2 Reserving Land for Public Purposes	No	
6.3 Site Specific Provisions	No	
7. Metropolitan Planning		
7.1 Implementation of the Metropolitan Plan for Sydney 2036	NA	

There are no inconsistencies between this Planning Proposal and any Direction.

Section C - Environmental, social, and economic impact

7. Is there any likelihood that critical habitat or threatened species populations or ecological communities, or their habitats, will be adversely affected as a result of the proposal?

No.

- 8. Are there any other likely environmental effects as a result of the planning proposal and how are they proposed to be managed?

 Nil.
- 9. How has the planning proposal adequately addressed any social and economic effects?

Zoning of this land as Zone RU3 is unreasonable. Returning the land to an equivalent rural zoning is the most appropriate action.

Section D - State and Commonwealth interests

- 10. Is there adequate public infrastructure for the planning proposal?
 Yes.
- 11. What are the views of State and Commonwealth public authorities consulted in accordance with the Gateway determination?

Nil.

Item 3 – Rezone Part of Broadwater National Park as Zone E1

Part 1 – Objectives or Intended Outcomes

The intended outcome from this Planning Proposal is to:

 rezone part of the Broadwater National Park from Zone SP2 Infrastructure (Waste or Resource Management Facility) to Zone E1 National Parks and Nature Reserves

Part 2 – Explanation of Provisions

When the SI LEP was prepared in 2012 it zoned National Park as Zone E1 National Parks and Nature Reserves, and landfills as Zone SP2 Infrastructure (Waste and Resource Management Facilities), see Figure 3.2.

The foundation for the preparation of the SI LEP mapping was the NSW Land Property Information's Digital Cadastre data base (DCDB). The DCDB is a representation of property boundaries for viewing in a Geographic Information System (GIS). The DCDB is continuously in a state of improvement as new survey records are added to what started from digitised paper maps.

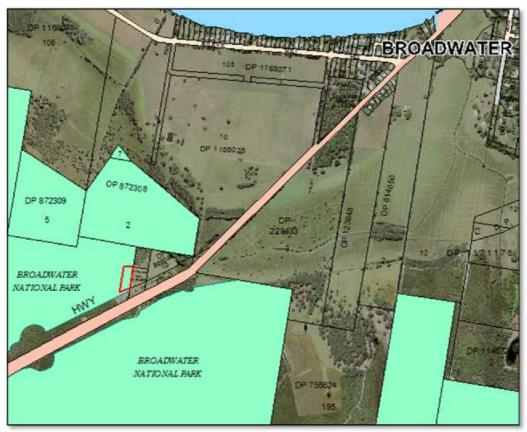


Figure 3.1. Locality Plan showing area of Broadwater National Park to be Zoned E1.

Recent surveying work for the realignment of the Pacific Highway at Broadwater has resulting in corrections being made to the DCDB. One such correction picked up that the Broadwater Landfill is about 40 metres narrower than had previously been depicted in the DCDB, see Figure 3.3. As a result the SP2 (Waste and Resource Management Facilities) zone boundary, representing the western edge of the Broadwater Landfill, now extends into what is now taken to be Broadwater National Park.

This Planning Proposal is to correctly zone about 4000m² of Broadwater National Park as Zone E1 on the Land Zone Map.

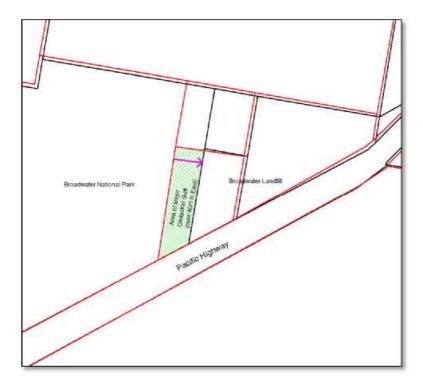


Figure 3.2. Plan showing DCDB in 2012 (red line) used to produce SI LEP, and DCDB in 2015 (Black). Western boundary Broadwater Landfill has moved 40 metres to east.

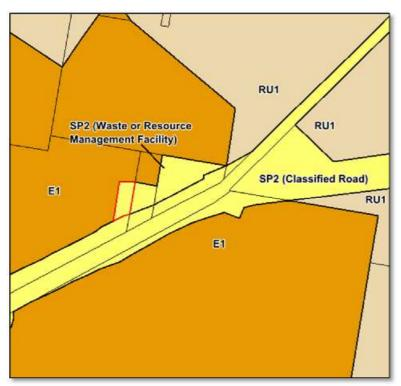


Figure 3.3. Extract from Richmond Valley LEP 2012 Land Zone Map showing part of the Broadwater National Park within Zone SP2 (Waste Infrastructure or Resource Management Facility)

Proposed Amendments

In brief, it is proposed to zone part of the Broadwater National Park, a 4000m² area to the west of the former Broadwater Landfill site, as Zone E1 National Parks and Nature Reserves.

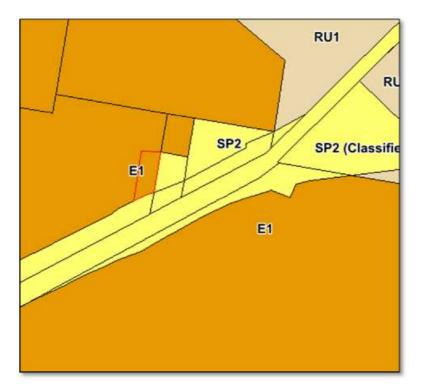


Figure 3.4. Proposed Amendment to the Richmond Valley LEP 2012 Land Zone Map - Sheet 9C - to identify a 4000m² area of Broadwater National Park as Zone E1.

Part 3 – Justification

Section A – Need for the planning proposal

- Is the planning proposal a result of any strategic study or report? No.
- Is the planning proposal the best means of achieving the objectives or intended outcomes, or is there a better way?

Yes.

Section B – Relationship to Strategic Planning Framework

Is the planning proposal consistent with the objectives and actions 3. contained within the applicable regional or sub-regional strategy (including the Sydney Metropolitan Strategy and exhibited draft strategies)?

Yes.

4. Is the planning proposal consistent with the local council's Community Strategic Plan or other local strategic plan?

Yes.

5. Is the planning proposal consistent with applicable State Environmental Planning Policies?

Table 1 outlines all State Environmental Planning Policies (SEPPs) and whether they are applicable and consistent. Where there is an inconsistency it will be further explained, including justification for the inconsistency, immediately following Table 1.

Table 3.1. Consideration of State Environmental Planning Policies

	Applicable	Consistent
SEPP No 1-Development Standards	No	
SEPP No 6-Number of Storeys in a Building	No	
SEPP No 14-Coastal Wetlands	No	
SEPP No 15-Rural Landsharing Communities	No	
SEPP No 21-Caravan Parks	No	
SEPP No 22-Shops and Commercial Premises	No	
SEPP No 30-Intensive Agriculture	No	
SEPP No 33-Hazardous and Offensive Development	No	
SEPP No 36-Manufactured Home Estates	No	
SEPP No 44-Koala Habitat Protection	No	
SEPP No 60-Canal Estate Development	No	
SEPP No 55-Remediation of Land	No	
SEPP No 62-Sustainable Aquaculture	No	
SEPP No 64-Advertising and Signage	No	
SEPP No 65-Design Quality of Residential Flat Development	No	
SEPP No 71-Coastal Protection	No	
SEPP (Affordable Rental Housing) 2009	No	
SEPP (Building Sustainability Index: BASIX) 2004	No	
SEPP (Exempt and Complying Development Codes) 2008	No	
SEPP (Housing for Seniors or People with a Disability) 2004	No	
SEPP (Infrastructure) 2007	No	
SEPP (Major Development) 2005	No	
SEPP (Mining, Petroleum Production and Extractive Industries) 2007	No	
SEPP (Rural Lands) 2008	No	
SEPP (Temporary Structures and Places of Public Entertainment) 2007	No	
SEPP (State and Regional Development) 2011	No	

There are no inconsistencies between this Planning Proposal and any SEPP.

6. Is the planning proposal consistent with applicable Ministerial Directions (s.117 directions)?

Table 2 outlines all Section 117 Directions (s117) and whether they are applicable and consistent. Where there is an inconsistency it will be further explained, including justification for the inconsistency, immediately following Table 2.

Table 3.2. Consideration of S117 Directions

	Applicable	Consistent
1. Employment and Resources		
1.1 Business and Industrial Zones	No	
1.2 Rural Zones	No	
1.3 Mining, Petroleum Production and Extractive Industries	No	
1.4 Oyster Aquaculture	No	
1.5 Rural Lands	No	
2. Environment and Heritage		
2.1 Environment Protection Zones	No	
2.2 Coastal Protection	No	
2.3 Heritage Conservation	No	
2.4 Recreation Vehicle Areas	No	
3. Housing, Infrastructure and Urban Development		
3.1 Residential Zones	No	
3.2 Caravan Parks and Manufactured Home Estates	No	
3.3 Home Occupations	No	
3.4 Integrating Land Use and Transport	No	
3.5 Development Near Licensed Aerodromes	No	
3.6 Shooting Ranges	No	
4. Hazard and Risk		
4.1 Acid Sulfate Soils	No	
4.2 Mine Subsidence and Unstable Land	No	
4.3 Flood Prone Land	No	
4.4 Planning for Bushfire Protection	No	
5. Regional Planning		
5.1 Implementation of Regional Strategies	No	
5.2 Sydney Drinking Water Catchments	No	

	Applicable	Consistent
5.3 Farmland of State and Regional Significance on the NSW Far North Coast	No	
5.4 Commercial and Retail Development along the Pacific Highway, North Coast	No	
5.5 Development in the vicinity of Ellalong, Paxton and Millfield (Cessnock LGA)	NA	
5.6 Sydney to Canberra Corridor	NA	
5.7 Central Coast 2008	NA	
5.8 Second Sydney Airport: Badgerys Creek	NA	
6. Local Plan Making		
6.1 Approval and Referral Requirements	No	
6.2 Reserving Land for Public Purposes	No	
6.3 Site Specific Provisions	No	
7. Metropolitan Planning		
7.1 Implementation of the Metropolitan Plan for Sydney 2036	NA	

There are no inconsistencies between this Planning Proposal and any Direction.

Section C - Environmental, social, and economic impact

7. Is there any likelihood that critical habitat or threatened species populations or ecological communities, or their habitats, will be adversely affected as a result of the proposal?

No.

8. Are there any other likely environmental effects as a result of the planning proposal and how are they proposed to be managed?

No.

9. How has the planning proposal adequately addressed any social and economic effects?

Yes.

Section D - State and Commonwealth interests

- 10. Is there adequate public infrastructure for the planning proposal?
 NA.
- 11. What are the views of State and Commonwealth public authorities consulted in accordance with the Gateway determination?

The Gateway Determination (26 November 2015) required consultation with the NSW Rural Fire Service and the NSW National Parks and Wildlife Service.

Council wrote to each Agency on 17 December 2015.

NSW National Parks & Wildlife Service - No concerns

Response by email on 24 December 2015 advising that "NPWS advices no issues with the rezoning to E1 as depicted as this is consistent with the current boundary of the Broadwater NP'.

NSW Rural Fire Service - No concerns

Response by mail dated 13 January 2016 advising that "The Service has reviewed the plans and documents received for the proposal and subsequently raise no concerns or issues in relation to bush fire."

Details Relating to All Items

Part 4 – Mapping

This Planning Proposal seeks to amend mapping in the *Richmond Valley Local Environmental Plan 2012*. The following Draft Map Cover Sheet provides details of the LEP Map types and sheets that will be replaced by this amendment:

Environmental Planning and Assessment Act 1979

Richmond Valley Local Environmental Plan 2012 (Amendment No ?)

Richmond Valley Council
Corner Walker Street and Graham Place
Casino, NSW 2470

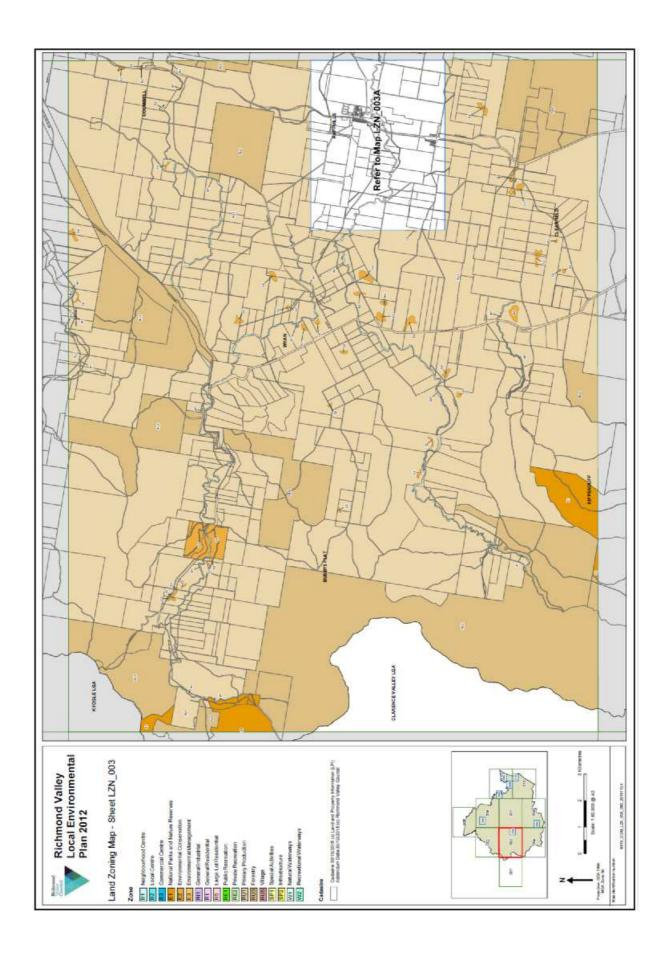
Map Cover Sheet

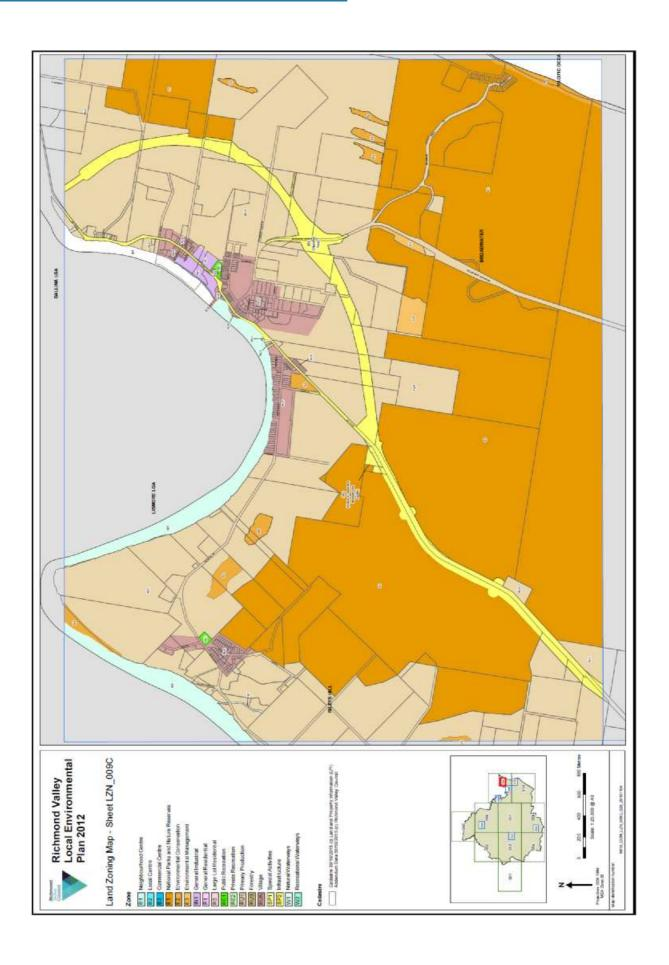
Map Sheet	Map Identification Number	79	
Land Zoning Map LZN_003 LZN_009C LZN_010A	6610_COM_LZN_003_080_20131107 6810_COM_LZN_009C_020_20120209 6610_COM_LZN_010A_020_20120209	-:	
Lot Size Map LSZ_003 LSZ_009C	6610_COM_LSZ_003_080_20131107 6610_COM_LSZ_009C_020_20131107	-	
Dwelling Opportunity Map DWE_010	6610_COM_DWE_010_080_20131107	=0	
The following maps shee Map Sheet	ts are adopted: Map Identification Number		
Map Sheet Land Zoning Map LZN 003 LZN 009C		3	
	Map Identification Number 6610_COM_LZN_003_080_20151104 6810_COM_LZN_009C_020_20151104	=	

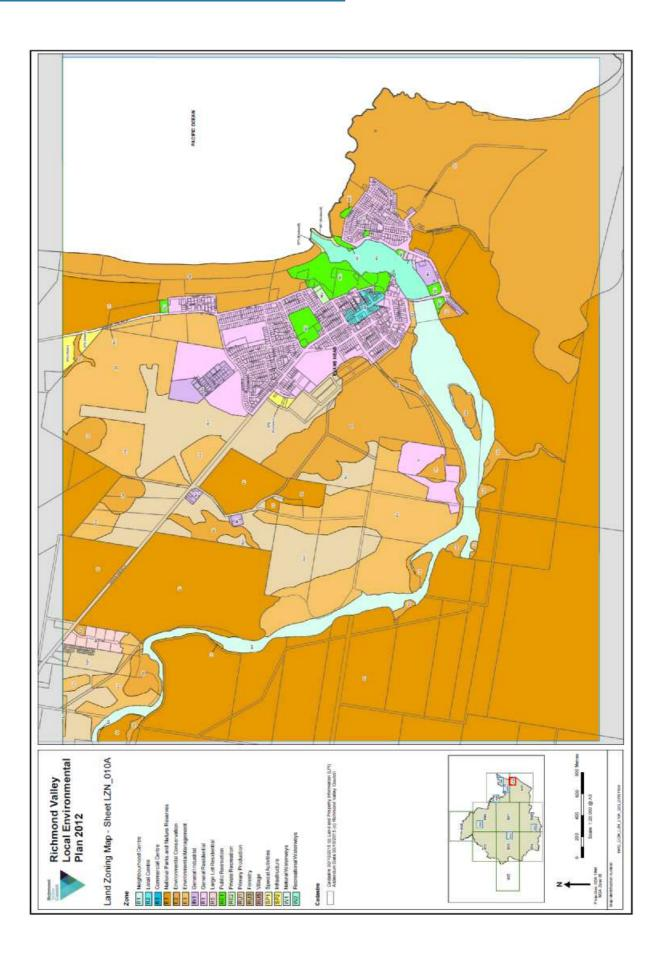
Land Zone Map

The Land Zone Map will be amended to change the following:

- Sheet 003 Change the zoning of Lot 11 DP777379 3280 Busbys Flat Road, Busbys Flat from Zone RU3 to RU1.
- Sheet 009C Change the zoning of A 4000m² area of Broadwater National Park at Broadwater from Zone SP2 (Waste or Resource Management Facility) to Zone E1.
- Sheet 0010A Change the zoning of Lot 475 DP755624 760 Woodburn-Evans Head Road, Evans Head from Zone IN1 to Zone RU1.



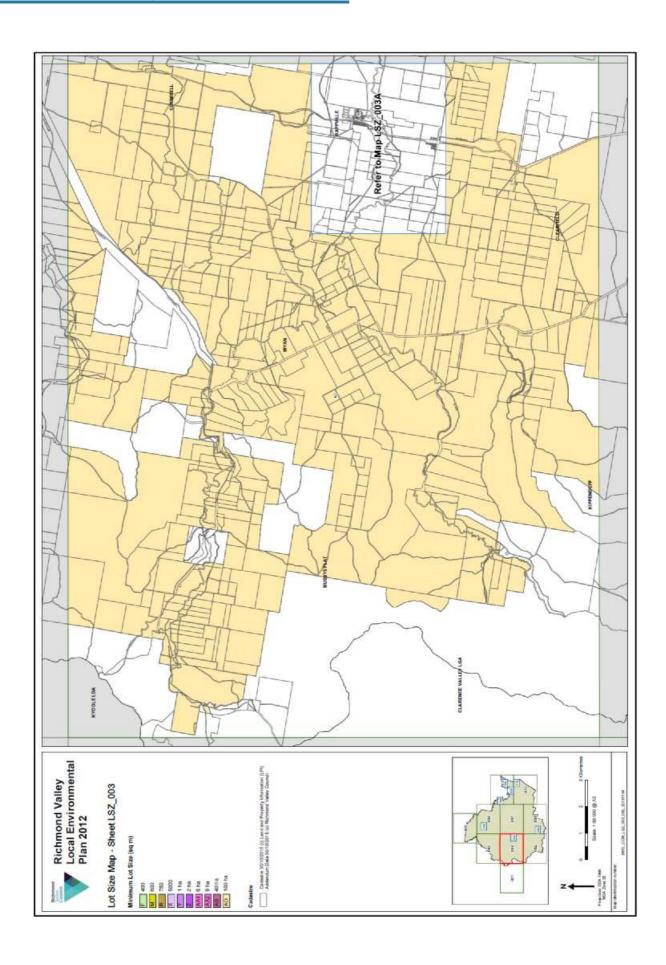


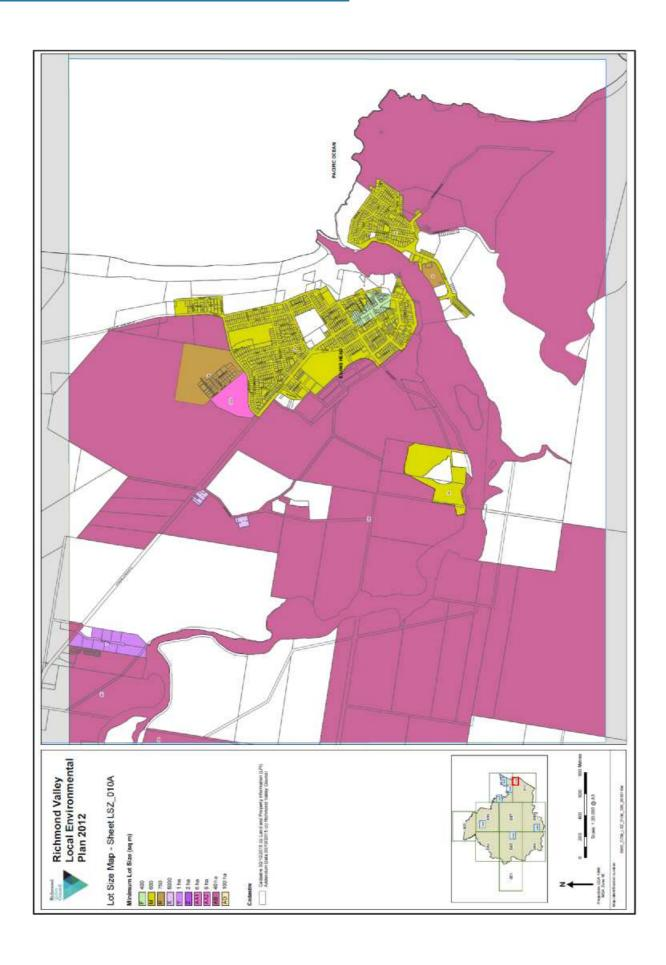


Lot Size Map

The Lot Size Map will be amended to change the following:

- Sheet 003 To change the Minimum Lot Size (MLS) of Lot 11 DP777379 - 3280 Busbys Flat Road, Busbys Flat from having no MLS to having a 100 ha MLS.
- Sheet 0010A To change the Minimum Lot Size (MLS) of Lot 475 DP755624 - 760 Woodburn-Evans Head Road, Evans Head from 5000m² to 40 ha.





Dwelling Opportunity Map

The Dwelling Opportunity Map will be amended to change the following:

Sheet 010 - To recognise a dwelling opportunity for Lot 475 DP755624 -760 Woodburn-Evans Head Road, Evans Head.

Part 5 – Community Consultation

This Planning Proposal has been prepared in accordance with Division 4 of Part 3 of the *Environmental Planning and Assessment Act 1979* (EP&A Act).

The community engagement requirements for preparation of a local environmental plan are generally defined by:

- the Gateway Determination specifying the minimum community consultation that must be undertaken – usually 28 days, and
- the Guidelines for preparing Local Environmental Plans specifying how and where a Planning Proposal will be notified.

Council initially sought a waiver for Community Consultation on the basis of this Planning Proposal was minor in nature (s.73A (1)(b)); and dealing with matters that will not have any significant adverse impact on the environment or adjoining land (s.73 (1)(c)).

Notwithstanding, the Gateway Determination has classified it as low impact and will require public exhibition for a minimum 14 days. This will be conducted following consultation with the NSW National Parks and Wildlife Service and the NSW Rural Fire Service, which has now been completed.

Part 6 – Project Timeline

Table 3. Estimated timeline for preparing amending Local Environmental Plan (revised following Gateway Determination)

Milestone	Timeline			
IVIIIestorie	Start	Finish		
Anticipated commencement date (date of Gateway determination)	Nov 2015	Dec 2015		
Anticipated timeframe for the completion of required technical information	NA			
Timeframe for government agency consultation (pre and post exhibition as required by Gateway determination)	Dec 2015	Jan 2016		
Commencement and completion dates for public exhibition period*	Jan 2016	Feb 2016		
Notice of Public Hearing	NA	NA		
Public Hearing	NA	NA		
Timeframe for consideration of submissions	Feb 2016	Feb 2016		
Report to Council post Exhibition	Mar 2016	NA		
Date of submission to the Department to finalise the LEP	NA	NA		
Timeframe for Parliamentary Counsel's Opinion and drafting of LEP	Mar 2016	Apr 2016		
Anticipated date RPA will make the plan (under delegation)	Apr 2016	Apr 2016		
Anticipated date RPA will forward to the department for notification.	Apr 2016	Apr 2016		

Contact Details

Tony McAteer Coordinator of Strategic Planner & Environment Richmond Valley Council Locked Bag 10 CASINO NSW 2470

Email: tony.mcateer@richmondvalley.nsw.gov.au

Phone: 02 66600276

Appendix A – List of Proposed Amendments

Itemised list of proposed changes to the *Richmond Valley Local Environmental Plan* 2012.

A. Changes to Text

Nil.

B. Changes to Maps

The following map sheets will be replaced:

- 6610_COM_LZN_003_080_20131107
- 6610_COM_LZN_009C_020_20120209
- 6610_COM_LZN_010A_020_20120209
- 6610_COM_LSZ_003_080_20131107
- 6610 COM LSZ 010A 020 20120131
- 6610_COM_DWE_003_080_20131107
- 6610_COM_DWE_010_020_20131107

Attachment 1 – Gateway Determination



SCANNED

2 7 NOV 2015

Doc. No.

Mr J Walker General Manager Richmond Valley Council Locked Bag 10 Casino NSW 2470 Our ref: PP_2015_RICHM_003_00(15/16552)

Copy to CEO 27/11/15

Dear Mr Walker

Planning proposal to amend Richmond Valley Local Environmental Plan 2012

I am writing in response to your Council's letter dated 10 November 2015 requesting a Gateway determination under section 56 of the *Environmental Planning and Assessment Act 1979* (the Act) in respect of the planning proposal to correct zoning errors in Evans Head, Busbys Flat and Broadwater.

As delegate of the Minister for Planning, I have now determined the planning proposal should proceed subject to the conditions in the attached Gateway determination.

I have also agreed, as delegate of the Secretary, the planning proposal's inconsistency with S117 Direction 1.1 Business and Industrial Zone is of minor significance. No further approval is required in relation to this Direction.

In relation to S117 Direction 4.4 Planning for Bushfire Protection, Council is to consult with the NSW Rural Fire Service and amend the planning proposal (if necessary) to take into consideration any comments prior to undertaking exhibition of the planning proposal. Council may still need to obtain the agreement of the Department's Secretary to comply with this Direction. Council should ensure this occurs prior to the plan being made.

Plan making powers were delegated to councils by the Minister in October 2012. It is noted that Council has requested to be issued with delegation for this planning proposal. I have considered the nature of Council's planning proposal and have decided to issue an authorisation for Council to exercise delegation to make this plan.

The amending Local Environmental Plan (LEP) is to be finalised within 6 months of the week following the date of the Gateway determination. Council should aim to commence the exhibition of the planning proposal as soon as possible. Council's request to draft and finalise the LEP should be made directly to Parliamentary Counsel's Office 6 weeks prior to the projected publication date. A copy of the request should be forwarded to the Department of Planning and Environment's Northern Region office for administrative purposes.

The State Government is committed to reducing the time taken to complete LEPs by tailoring the steps in the process to the complexity of the proposal, and by providing clear and publicly available justification for each plan at an early stage. In order to meet these commitments, the Minister may take action under section 54(2)(d) of the Act if the time frames outlined in this determination are not met.

Northern Region 49 Victoria St Grafton NSW 2460 | Locked Bag 9022 Grafton NSW 2460 T: 02 6641 6600 | F: 02 6641 6601 | E: northcoast@planning.nsw.gov.au | www.planning.nsw.gov.au

Should you have any queries in regard to this matter, I have arranged Ms Katrina Burbidge of the Department's regional office to assist you. Ms Burbidge can be contacted on (02) 6641 6606.

Yours sincerely

Stephen Murray General Manager, Northern Region

Planning Services

Encl:
Gateway Determination
Written Authorisation to Exercise Delegation
Attachment 5 – Delegated Plan Making Reporting Template



Gateway Determination

Planning proposal (Department Ref: PP_2015_RICHM_003_00): to correct zoning errors in Evans Head (Lot 475 DP755624), Busbys Flat (Lot 11 DP777379) and the Broadwater National Park.

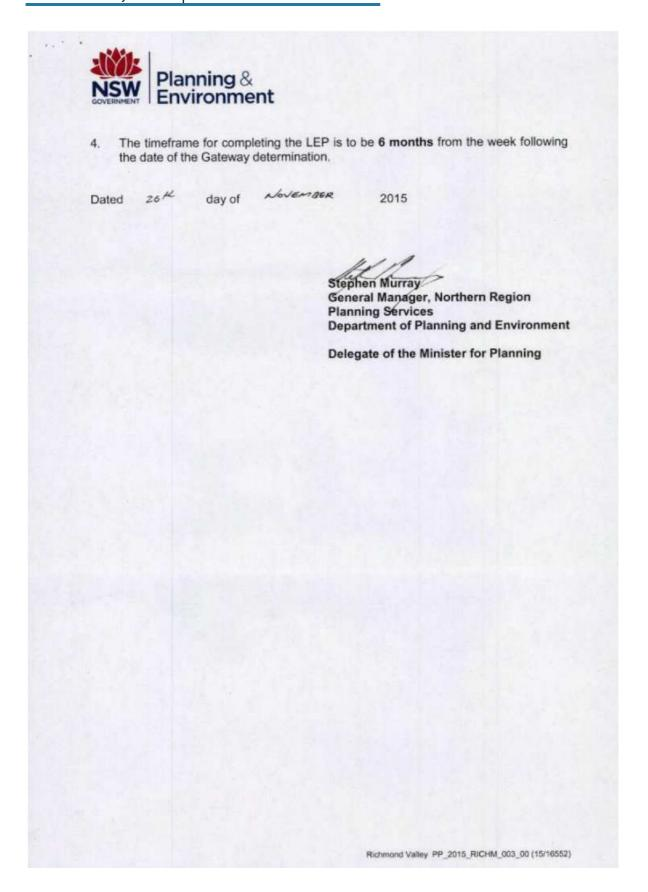
I, the General Manager, Northern Region at the Department of Planning and Environment as delegate of the Minister for Planning, have determined under section 56(2) of the *Environmental Planning and Assessment Act 1979* (the Act) that an amendment to the Richmond Valley Local Environmental Plan (LEP) 2012 to correct zoning errors in Evans Head, Busbys Flat and Broadwater should proceed subject to the following conditions:

- Community consultation is required under sections 56(2)(c) and 57 of the Act as follows:
 - the planning proposal is classified as low impact as described in A Guide to Preparing LEPs (Department of Planning and Infrastructure 2013) and must be made publicly available for a minimum of 14 days; and
 - (b) the relevant planning authority must comply with the notice requirements for public exhibition of planning proposals and the specifications for material that must be made publicly available along with planning proposals as identified in section 5.5.2 of A Guide to Preparing LEPs (Department of Planning and Infrastructure 2013).
- Consultation is required with the following public authorities under section 56(2)(d) of the Act and/or to comply with the requirements of relevant S117 Directions:
 - Office of the Environment and Heritage (National Parks and Wildlife Service);
 and
 - NSW Rural Fire Service (S 117 Direction 4.4 Planning for Bushfire Protection).

Each public authority is to be provided with a copy of the planning proposal and any relevant supporting material, and given at least 21 days to comment on the proposal.

 A public hearing is not required to be held into the matter by any person or body under section 56(2)(e) of the Act. This does not discharge Council from any obligation it may otherwise have to conduct a public hearing (for example, in response to a submission or if reclassifying land).

Richmond Valley PP_2015_RICHM_003_00 (15/16552)





WRITTEN AUTHORISATION TO EXERCISE DELEGATION

Richmond Valley Council is authorised to exercise the functions of the Minister for Planning under section 59 of the *Environmental Planning and Assessment Act 1979* that are delegated to it by instrument of delegation dated 14 October 2012, in relation to the following planning proposal:

Number	Name
PP_2015_RICHM_003_00	Planning proposal to correct zoning errors in Evans Head (Lot 475 DP755624), Busbys Flat (Lot 11 DP777379) and the Broadwater National Park.

In exercising the Minister's functions under section 59, the Council must comply with the Department of Planning and Environment's "A guide to preparing local environmental plans" and "A guide to preparing planning proposals".

Dated 26 November 2015

Stephen Murray

General Manager, Northern Region

Planning Services

Department of Planning and Environment

Delegate of the Minister for Planning

Attachment 2 - Information Checklist

STEP 1. Required for all Proposals

- · Objectives and intended outcome
- Mapping (including current and proposed zones)
- Community consultation (agencies to be consulted)
- Explanation of provisions
- Justification and process for implementation (including compliance assessment against relevant section 117 direction/s)

STEP 2. Matters - Considered on a Case by Case Basis

STEP 2. Matters – Consider	ed on	a Ca	ise by Case Basis		
PLANNING MATTERS OR ISSUES	To be considered	N/A	PLANNING MATTERS OR ISSUES	To be considered	N/A
Strategic Planning Context			Resources (including drinking water,		\boxtimes
Demonstrated consistency with relevant Regional Strategy		\boxtimes	minerals, oysters, agricultural lands, fisheries, mining)		
 Demonstrated consistency with relevant Sub-Regional strategy 			Sea level rise Urban Design Considerations		
 Demonstrated consistency with or support for the outcomes and actions of relevant DG endorsed local strategy 		\boxtimes	 Existing site plan (buildings vegetation, roads, etc) 	\boxtimes	
Demonstrated consistency with Threshold Sustainability Criteria			 Building mass/block diagram study (changes in building height and FSR) 		
Site Description/Context			Lighting impact		\boxtimes
Aerial photographs Site photographs			 Development yield analysis (potential yield of lots, houses, employment generation) 		
Site photos/photomontage			Economic Considerations		
Traffic and Transport Considerations			Economic impact assessment		\boxtimes
Local traffic and transport			Retail centres hierarchy		\boxtimes
• TMAP		\boxtimes	Employment land		
Public transport		\boxtimes	Social and Cultural Considerations		
Cycle and pedestrian movement		\boxtimes	Heritage impact		\boxtimes
Environmental Considerations			Aboriginal archaeology		
Bushfire hazard		\boxtimes	Open space management		
Acid Sulfate Soil			European archaeology		
Noise impact		\boxtimes	Social & cultural impacts		
Flora and/or fauna		\boxtimes	Stakeholder engagement		
 Soil stability, erosion, sediment, landslip assessment, and subsidence 			Infrastructure Considerations	_	
Water quality		\boxtimes	 Infrastructure servicing and potential funding arrangements 		
Stormwater management		\boxtimes	Miscellaneous/Additional Considerations		
Flooding			Community Strategic Plan		
• Land/site contamination (SEPP55)		\boxtimes			N.

Attachment 3 – Evaluation Criteria for the Delegation of plan making functions

Checklist for the review of a request for delegation of plan making functions to councils.

Local Government Area:

Richmond Valley Council

Name of draft LEP:

Richmond Valley Local Environmental Plan 2012 (Amendment No.?)

Address of Land (if applicable):

This amendment will apply to:

- Lot 475 DP755624 760 Woodburn-Evans Head Road, Evans Head
- Lot 11 DP777379 3280 Busbys Flat Road, Busbys Flat
- Part of Broadwater National Park (approx. 4000m² fronting the Pacific Highway immediately west of the Broadwater Landfill which is located on Lot 7011 DP1051693)

Intent of draft LEP:

It is the intent of this amendment to correct several zoning errors made during the preparation of the *Richmond Valley LEP 2012*.

Additional Supporting Points/Information:

Nil

Evaluation Criteria for the issuing of an Authorisation

(Note. where the matter is identified as relevant and the	Council response		Department assessment	
requirement has not been met, council is to attach information to explain why the matter has not been addressed)	Y/N	Not relevant	Agree	Not agree
Is the planning proposal consistent with the Standard Instrument Order, 2006?	Y			
Does the planning proposal contain an adequate explanation of the intent, objectives, and intended outcome of the proposed amendment?	Y			
Are appropriate maps included to identify the location of the site and the intent of the amendment?	Υ			
Does the planning proposal contain details related to proposed consultation?	Y			
Is the planning proposal compatible with an endorsed regional or sub-regional planning strategy or a local strategy endorsed by the Director-General?		NA		

(Note. where the matter is identified as relevant and the	Council	response	Department assessment	
requirement has not been met, council is to attach information to explain why the matter has not been addressed)	Y/N	Not relevant	Agree	Not agree
Does the planning proposal adequately address any consistency with all relevant S117 Planning Directions?	Y			
Is the planning proposal consistent with all relevant State Environmental Planning Policies (SEPPs)?	Y			
Minor Mapping Error Amendments	Y/N			
Does the planning proposal seek to address a minor mapping error and contain all appropriate maps that clearly identify the error and the manner in which the error will be addressed?	Y			
Heritage LEPs	Y/N			
Does the planning proposal seek to add or remove a local heritage item and is it supported by a strategy/study endorsed by the Heritage Office?		NA		
Does the planning proposal include another form of endorsement or support from the Heritage Office if there is no supporting strategy/study?		NA		
Does the planning proposal potentially impact on an item of State Heritage Significance and if so, have the views of the Heritage Office been obtained?		NA		
Reclassifications	Y/N			
Is there an associated spot rezoning with the reclassification?		NA		
If yes to the above, is the rezoning consistent with an endorsed Plan of Management (POM) or strategy?		NA		
Is the planning proposal proposed to rectify an anomaly in a classification?	N			
Will the planning proposal be consistent with an adopted POM or other strategy related to the site?		NA		
Will the draft LEP discharge any interests in public land under section 30 of the <i>Local Government Act 1993</i> ?		NA		
If so, has council identified all interests; whether any rights or interests will be extinguished; any trusts and covenants relevant to the site; and, included a copy of the title with the planning proposal?		NA		
Has the council identified that it will exhibit the planning proposal in accordance with the Department's Practice Note (PN 09-003) Classification and reclassification of public land through a local environmental plan and Best Practice Guideline for LEPs and Council Land?		NA		
Has council acknowledged in its planning proposal that a Public Hearing will be required and agreed to hold one as part of its documentation?		NA		
Spot Rezonings	Y/N			
Will the proposal result in a loss of development potential for the site (ie reduced FSR or building height) that is not supported by an endorsed strategy?	N			

(Note	(Note. where the matter is identified as relevant and the requirement has not been met, council is to attach information to explain why the matter has not been addressed)		response	Department assessment	
requi			Not relevant	Agree	Not agree
ident	e rezoning intended to address an anomaly that has been ified following the conversion of a principal LEP into a dard Instrument LEP format?	Y			
in an	he planning proposal deal with a previously deferred matter existing LEP and if so, does it provide enough information to the plain how the issue that lead to the deferral has been essed?	N			
	s, does the planning proposal contain sufficient documented cation to enable the matter to proceed?		NA		
	the planning proposal create an exception to a mapped lopment standard?	N			
Secti	ion 73A matters	Y/N			
Does	the proposed instrument				
a.	correct an obvious error in the principal instrument consisting of a misdescription, the inconsistent numbering of provisions, a wrong cross-reference, a spelling error, a grammatical mistake, the insertion of obviously missing words, the removal of obviously unnecessary words or a formatting error?;	N			
b.	address matters in the principal instrument that are of a consequential, transitional, machinery or other minor nature?; or	Y			
C.	deal with matters that do not warrant compliance with the conditions precedent for the making of the instrument because they will not have any significant adverse impact on the environment or adjoining land?	Y			

(Note. the Minister (or Delegate) will need to form an Opinion under section 73(A(1)(c)) of the Act in order for a matter in this category to proceed).

Notes.

- Where a council responds 'yes' or can demonstrate that the matter is 'not relevant', in most cases, the planning proposal will routinely be delegated to council to finalise as a matter of local planning significance.
- Endorsed strategy means a regional strategy, sub-regional strategy, or any other local strategic planning document that is endorsed by the Director-General of the Department.